WWW.RALLYNAVIGATOR.COM

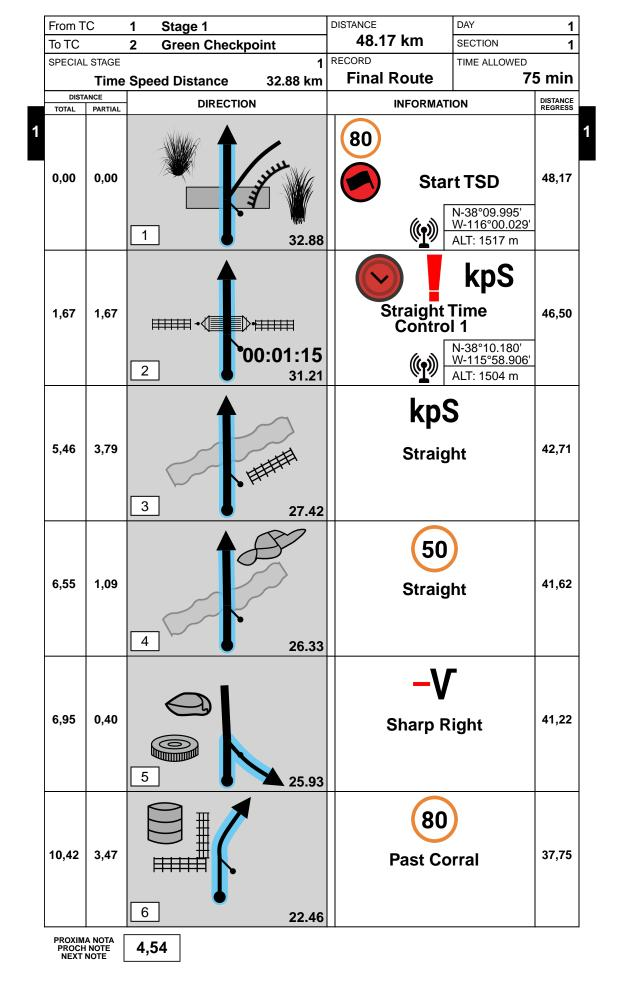


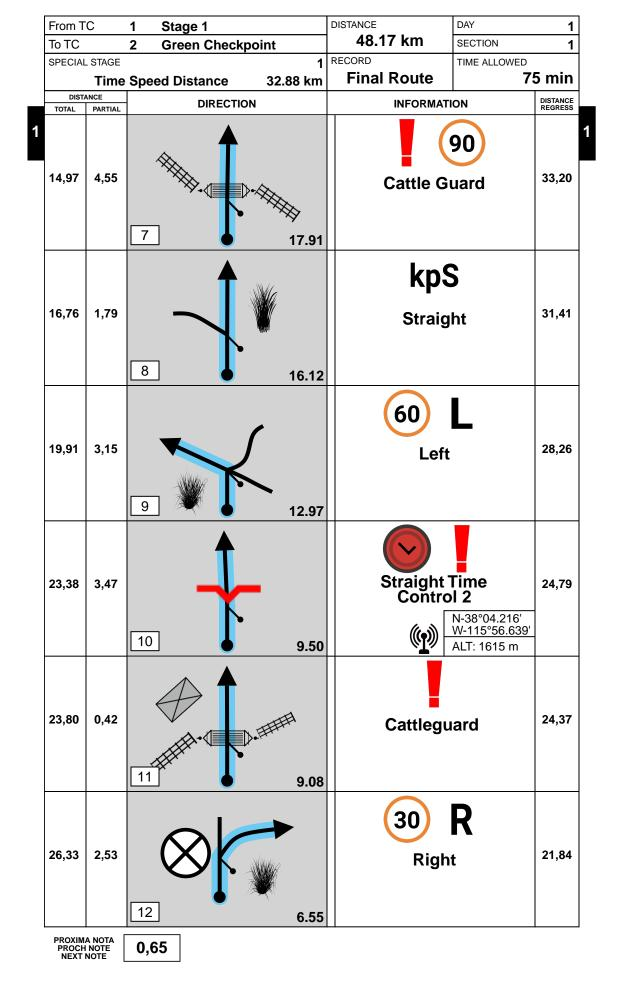
Time Speed Distance Sample Route						
48 Kilometers	Day 1 of Rally Competition and its time to shine!					
26 Waypoints	The Enduro route travels near the Nevada Test and Training Range, including the infamous Area 51 - a top secret base the government didn't even admit was real until 2013 - where countless strange "UFO" sightings have been reported. Keep your eyes open!					
48 Fuel Range						
START Stage 1		FINISH Green Checkpoint				
	WAR	NING!!!				

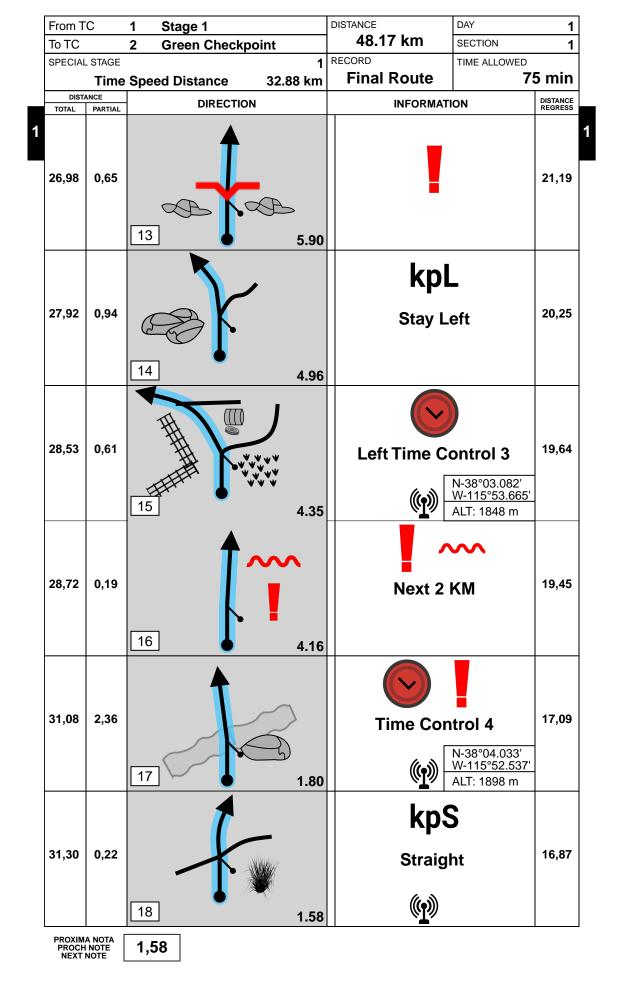
THIS ROUTE MAY BE DANGEROUS. FOLLOW THIS ROUTE AT YOUR OWN RISK.

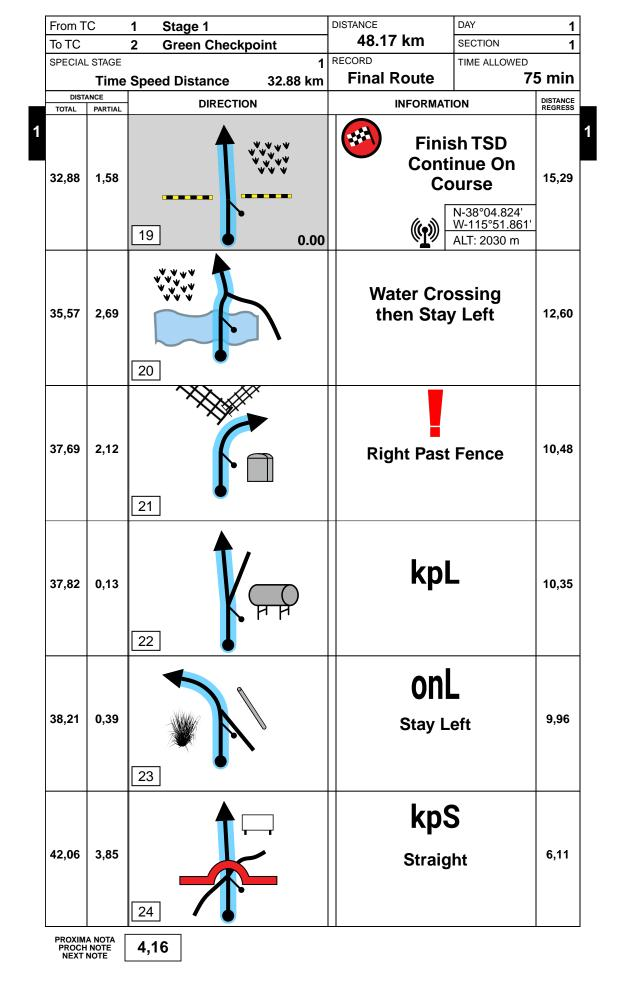
Conditions change over time. Route leads to remote areas many miles from help. This is not a "closed" course. The route crosses and travels on public roads and highways where other vehicles, pedestrians, and animals may be present. Some hazards are identified here, for illustration purposes only, but most hazards are not identified or marked. Information provided is approximate, and should not be considered precise. Obey all laws and use caution at all times. If signs, maps, or other indicators suggest the route travels into closed, illegal, private property, or otherwise restricted areas, this roadbook should not be followed into such areas.

RALLY NAVIGATOR IS NOT RESPONSIBLE FOR THE ACCURACY OR SAFETY OF THIS ROUTE.









From T	С	1	Stage 1		DISTANCE	DAY	1
To TC		2	Green Chec	kpoint	48.17 km	SECTION	1
SPECIAL	SPECIAL STAGE 1		RECORD TIME ALLOWED				
Time Speed Distance 32.88 km		Final Route 7		5 min			
	DIRECTION		INFORMATION		DISTANCE		
TOTAL	PARTIAL	DIRECTION					
46,22	4,16	25			kp: Straig		1,95
48,17	1,95	26			Arrive Green Checkpoint N-38°11.166' W-115°55.051' ALT: 1506 m		0,00

48	26		48 Km	
Km	Waypoints		Fuel Range	
START Stage 1		FINISH Green Checkpoint		

POWERED BY



Time Speed Distance Sample Route

WWW.RALLYNAVIGATOR.COM